


HILLIER NURSERIES LIMITED, AMPFIELD HOUSE, AMPFIELD, ROMSEY, HAMPSHIRE, SO51 9PA, ENGLAND.
TEL: BRAISHFIELD (01794) 368733 FAX: (01794) 368813

IN YOUR REPLY, PLEASE QUOTE DATE AND REFERENCE

**DEPOSIT OF STATEMENT AND PLAN
SECTION 31(6) OF THE HIGHWAYS ACT 1980**

To: Hampshire County Council

1. I am a Trustee of the Hillier Executive Pension Scheme which owns the freehold of the land known as the Ampfield Estate more particularly delineated on the plan accompanying this statement and thereon edged red ("the property") and also Managing Director of Hillier Nurseries Limited which is the tenant of the property.
2. The property lies in the Parish of Ampfield.
3. The ways coloured purple on the said plan have been dedicated as footpaths.
4. No other ways over the land have been dedicated for use by the public.
7. The deposit shall comprise this statement and accompanying plan.

Signed 

ROBERT TRANT HILLIER for and on behalf of the Landowner

Name of landowner: The Trustees of the Hillier Executive Pension Scheme

Address: Ampfield House, Ampfield, Romsey, Hampshire, SO51 9PA

Date: 28. October 1996

signed (witness )

Name of witness JULIAN HARTWELL

Address: 12 St. Thomas Street
Winchester

Occupation Solicitor



INVESTOR IN PEOPLE

HILLIER NURSERIES LIMITED, AMPFIELD HOUSE, AMPFIELD, ROMSEY, HAMPSHIRE, SO51 9PA, ENGLAND.
TEL: BRAISHFIELD (01794) 368733 FAX: (01794) 368813

IN YOUR REPLY, PLEASE QUOTE DATE AND REFERENCE

STATUTORY DECLARATION


SECTION 31(6) OF THE HIGHWAYS ACT 1980


**I, Robert Trant Hillier, DO SOLEMNLY AND SINCERELY DECLARE
as follows:**

1. I am a Trustee of the Hillier Executive Pension Scheme which owns the freehold of the land known as the Ampfield Estate more particularly delineated on the plan accompanying this declaration and thereon edged red ("the property") and also Managing Director of Hillier Nurseries Limited which is the tenant of the property.
2. On the 28th October 1996 I deposited with Hampshire County Council, being the appropriate Council, a statement accompanied by a plan delineating the property by red edging which stated that the ways coloured purple on the said plan and on the plan accompanying this declaration had been dedicated as footpaths. No other ways had been dedicated as footpaths over the property.
3. No additional ways have been dedicated over the property since the statement dated 28th October 1996 referred to in 2. above and at the present time the freeholder has no intention of dedicating any more public rights of way over the property.

AND I MAKE this solemn declaration on the 28th day of October 1996
conscientiously believing it to be true and by virtue of the Statutory Declarations Act
1835

Declared at Ampfield House, Ampfield, Romsey, Hampshire

Signature of landowner 

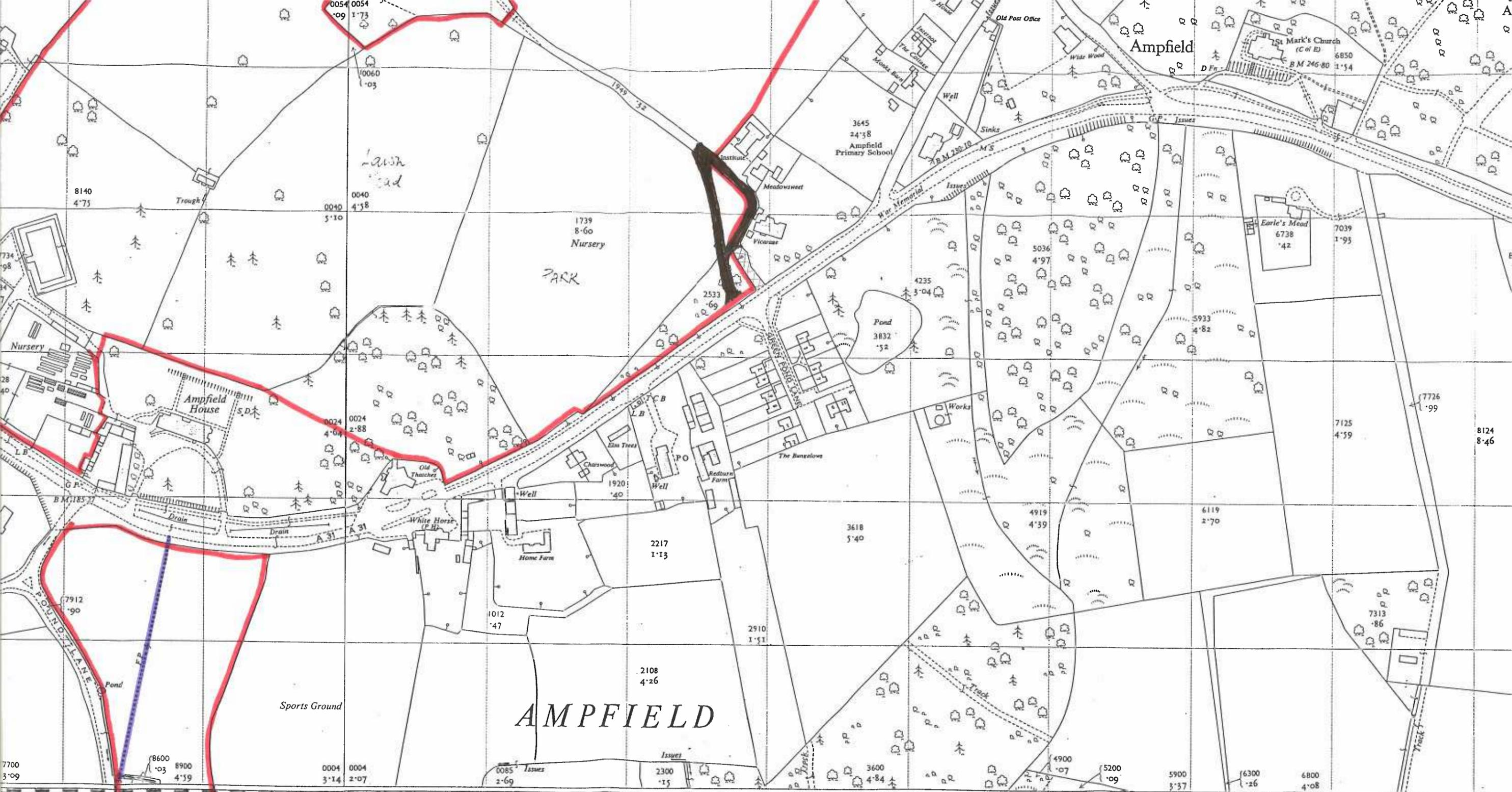
Before me 

Solicitor

(Commissioner for Oaths or a Justice of the Peace or Solicitor)



INVESTOR IN PEOPLE



398 399 401 402 403 404 405 406 407 408
 Metres 40000
 Feet 100 0 500 1000 1500 2000 2500
 SU 4022
 ROMSEY AND STOCKBRIDGE R D
 Ampfield Common Piece

© Crown Copyright 1960. Price 10/- net. Made and published by the Director General of the Ordnance Survey, Chessington, Surrey, 1961. Reconstituted from former County Series plans and revised 1960.

PARCEL NUMBERS AND ACREAGES
 number and acreage of each parcel of land is shown within the parcel. It is important in identifying a parcel to specify the number(s) of the plan(s) on which it falls.
 IN PARCELS DIVIDED BY THE SHEET EDGE, THE ACREAGES ARE SHOWN TO SHEET EDGE ONLY.

The West half of this sheet is Plan SU 4023
 The East half of this sheet is Plan SU 4123

Antiquities..... (site of)
 Change of boundary mering.....
 Limit of area within which the acreages of individual parcels are not shown..... ?
 Levelling Information
 Altitudes of Bench Marks and Surface Levels are given in feet above the Newlyn Datum.
 Bench Mark lists, containing fuller and possibly later levelling information, are obtainable from the Director General, Ordnance Survey.
 Boundary Mering Abbreviations
 Base of Bank..... BB
 Centre of Old Course of Stream..... COCS
 Face of Wall..... FW
 Antiquities.....
 Bench Mark.....
 " " Fundamental.....
 Parcels joined for acreages.....
 Surface Level.....
 Revision Point or Traverse Station.....
 Triangulation Station.....

This is the plan referred
 declaration of ROBERT TR
 made before me
 J.E.M. Heston
 Solicitor
 This 28th day of October 1960